

### **EUPOS®** - an Outline

### by Jaroslav Šimek

Research Institute of Geodesy, Topography and Cartography - Geodetic Observatory Pecný Ústecká 98, CZ-250 66 Zdiby

4th EUPOS® Council and Technical Meeting Bratislava, Slovakia, 20 – 21 November 2017

### What is *EUPOS*<sup>®</sup> ?

- EUPOS® is a free association of Eurpean public institutions aiming at establishing a uniform DGNSS based infrastructure in Central and Eastern Europe
- EUPOS<sup>®</sup> is a ground based European regional GNSS augmentation system
- EUPOS® is a mosaic of national DGNSS segments operating according to common standards
- EUPOS® provides DGNSS correction data for real-time positioning and navigation and the data for post-processing
- *EUPOS*® supports precise positioning and navigation (metre, submetre and centimetre in RT, centimetre and better in PP)
- EUPOS<sup>®</sup> is evolving in both intensive and extensive way by accepting new technical developments
- EUPOS<sup>®</sup> collaborates with other international organizations and scientific institutions acting in the field of GNSS technology

# **EUPOS®** - a History

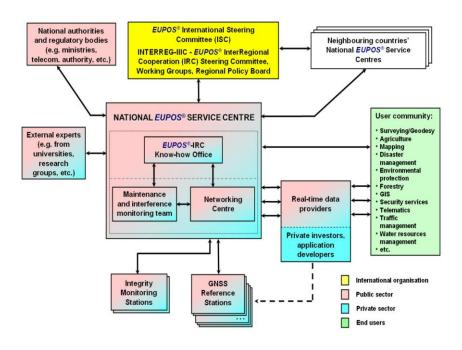
- Workshop "Multifunctional GNSS Reference Station Systems for Europe", Berlin, 4 – 5 March 2002 – organized by the Berlin Senate Department for Urban Development and the European Academy for Urban Environment
- 60 participants from 16 countries
- Founding Committee (later ISC) + EUPOS<sup>®</sup>
  Office established (Berlin, Senat)
- 2014 reorganization, new ToR,
  Chairmanship, Office relocated to Warsaw

# **EUPOS®** Structure (1)

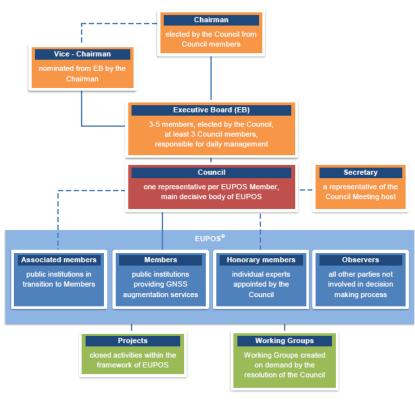
- Council one representative nominated by each Member
- Executive Board manages activities on daily basis
- EUPOS<sup>®</sup> Working Groups (QM, ECC)
- National Service Centres contacts with council delegates, contacts with national authorities and users, network operation, network integrity check, technical developments, personnel training, developing applications, public relations
- Authorized EUPOS<sup>®</sup> resellers
- Manufacturers of EUPOS® compatible hardware and software

# **EUPOS®** Structure (3)

#### Functional structure 2002 -2014



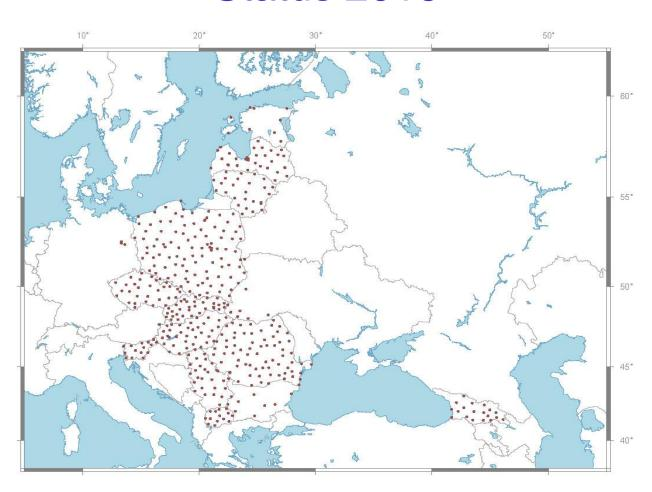
# Membership and organisation since May 2014



### Membership

- Full member
- Associated member
- Honorary member
- Observer
- Countries + institutions
- At present 15 institutions are full members
- 2 associated members

# **EUPOS®** Stations contributing to ESDB Status 2016



### **EUPOS®** Technical Issues (1)

- EUPOS® Technical Standards, Rev. 3 (since 2013)
- DGNSS for RT positioning and navigation, accuracy
  2m 0.5m for moving objects and 0.2m for static
- Network RTK for precise RT positioning 2 cm
- Geodetic, post-processing 1 cm and better
- Data streams transmitted via Internet
- NTRIP technology, RTCM SC104 format
- Additionally radio or TV VHF broadcasting
- System availability on the level of at least 99%
- Availability upgrade up to 99.9% is realistic

## **EUPOS®** Technical Issues (2)

- EUPOS deploys unified standards and communication lines to achieve full interoperability and compatibility
- Reference stations receive signals from GPS and GLONASS satellites, Galileo expected
- · Guidelines for single site design
- Guidelines for cross-border data exchange
- Guidelines for reference frame fixing (in 2014 recommended to use current EUREF guidelines)

### **EUPOS®** Outreach Activities

- EUREF MoU signed in June 2014
- EUMETNET MoU signed in May 2013
- EuroGeographics establishment of EuroGeographics
   Positioning Knowledge Exchange Network (PosKEN) →
   EuroGeographics + EUREF + EUPOS + CLGE
- UN OOSA
- International Committee on GNSS (ICG) established to promote GNSS infrastructure on global basis (endorsed by the UN General Assembly) - EUPOS is ICG member
- Technical Cooperation with Industry (TCI)
- RTCM Member Special Committee 104 (until 2015)

### **EUPOS®** in European Programmes (1)

- INTERREG IIIC interregional cooperation
- Promoting EUPOS services for regional development
- Integration of EUPOS services into regional decision processes
- 8 EUPOS countries, 9 institutions
- 4 work packages
- Duration: Oct 1, 2006 Dec 31, 2007

### **Achievements**

- Incentive to building up CORS networks
- System of standards and guidelines
- Outreach activities
- EUPOS® symposia (impact on professionals from different fields of activities) 2005, 2008, 2009 (Berlin), 2010 (Brussels), 2011 (Berlin)
- *EUPOS*® in international programmes and projects

# Challenges

- EUPOS® disposes of a large observation data and product volume which represents a potential that can benefit a number of activities, among others in science
- Reference frames, velocities
- Ground based meteorology
- Geodynamics, neotectonics ...
- Space weather, upper atmosphere studies
- Gravity field modelling
- Mixed problems (ionosphere x earthquakes)

### Outlook

- To vitalize EUPOS® and its activities towards making full use of its potential
- To develop EUPOS® as a multi-GNSS facility
- To extend EUPOS<sup>®</sup> both geographically and in application sphere
- To keep and develop all outreach links, WGs, projects, centres but also EUPOS<sup>®</sup> Symposia

# Thank you for your attention

http://www.eupos.org